OWNER'S STATEMENT

WE HEREBY STATE THAT WE ARE THE SOLE OWNERS OF AND HAVE THE RIGHT, TITLE, AND INTEREST IN AND TO THE REAL PROPERTY INCLUDED WITHIN THE SUBDIVISION SHOWN UPON THIS MAP AND ARE THE ONLY PERSONS WHOSE CONSENT IS NECESSARY TO PASS A CLEAR TITLE TO SAID PROPERTY, AND WE CONSENT TO THE MAKING AND FILING OF SAID MAP OF THE SUBDIVISION SHOWN WITHIN THE BORDER LINES AND HEREBY DEDICATE TO PUBLIC USE THE PUBLIC UTILITY EASEMENTS SHOWN HEREON.

NO BUILDING OR OTHER STRUCTURES ARE TO BE ERECTED NEARER TO THE STREET LINES SHOWN THAN THE DISTANCES INDICATED BY THE BUILDING SETBACK LINES HEREON SHOWN.

SOILAND, A CO PARTNERSHIP BY: MARVIN SOILAND, PARTNER

OWNER'S NOTARY CERTIFICATE

STATE OF CALIFORNIA SS

COUNTY OF SONOMA

ON THIS 304 DAY OF AUGUST, 1990, BEFORE ME, THE UNDERSIGNED, A NOTARY PUBLIC IN AND FOR SAID STATE AND COUNTY, RESIDING THEREIN, DULY COMMISSIONED AND SWORN, PERSONALLY APPEARED MARVIN SOILAND, PERSONALLY KNOWN TO ME, OR PROVED TO ME ON THE BASIS OF SATISFACTORY EVIDENCE, TO BE THE PERSON WHO EXECUTED THE WITHIN INSTRUMENT ON BEHALF OF SOILAND, A CO PARTNERSHIP, AND ACKNOWLEDGED TO ME THAT SUCH PARTNERSHIP EXECUTED THE SAME AS OWNER.

IN WITNESS WHEREOF, MY HAND AND OFFICIAL SEAL. Manline S. Barney NOTARY PUBLIC IN AND FOR SAID STATE AND COUNTY MY COMMISSION EXPIRES: 222-4

OFFICIAL SEAL My Comm. Expires Feb. 22, 1991

TAX COLLECTOR'S CERTIFICATE

ACCORDING TO THE RECORDS IN THE OFFICE OF THE UNDERSIGNED, THERE ARE NO LIENS AGAINST THIS SUBDIVISION, OR ANY PART THEREOF, FOR UNPAID STATE, COUNTY, MUNICIPAL, OR LOCAL TAXES OR SPECIAL ASSESSMENTS COLLECTED AS TAXES, EXCEPT TAXES OR SPECIAL ASSESSMENTS COLLECTED AS TAXES NOT YET PAYABLE. MY ESTIMATE OF TAXES OR SPECIAL ASSESSMENTS COLLECTED AS TAXES NOT YET PAYABLE IS \$ 52. 400.00 THE LAND IN SAID SUBDIVISION IS NOT SUBJECT TO A SPECIAL ASSESSMENT OR BOND WHICH MAY BE PAID IN FULL.

SECURITY REQUIRED PURSUANT TO GOVERNMENT CODE SECTIONS 66493 (A) AND 66493 (C) ARE HEREBY ACCEPTED AND APPROVED.

DATE 9-4 19**90**.

andra Conley, Jax. Call. Supe TAX COLLECTOR

COUNTY OF SONOMA, STAFE OF CALIFORNIA

CLERK OF THE BOARD OF SUPERVISORS

COUNTY OF SONOMA, STATE OF CALIFORNIA

COUNTY CLERK'S CERTIFICATE

I CERTIFY THAT ALL BONDS, MONEY, OR NEGOTIABLE BONDS REQUIRED UNDER THE PROVISIONS OF THE SUBDIVISION MAP ACT TO SECURE PAYMENT OF TAXES AND ASSESSMENTS-HAVE BEEN FILED WITH AND APPROVED BY THE COUNTY OF SONOMA; NAMELY, BONDS UNDER GOVERNMENT CODE SECTIONS 66493(A) AND 66493(C) IN THE SUMS OF 53, 400 2 AND \$_____, RESPECTIVELY.

I FURTHER CERTIFY THAT THE BOARD OF SUPERVISORS OF THE COUNTY OF SOMOMA HAS APPROVED THIS FINAL MAP; SAID BOARD OF SUPERVISORS REJECTS THE PUBLIC UTILITY EASEMENTS SHOWN HEREON.

DATE LAND 24 RESOLUTION NO. 90-1751

QL

FIDELITY NATIONAL TITLE INSURANCE CON

TRUSTEE'S CERTIFICATE

baile lace by

TRUSTEE'S NOTARY CERTIFICATE

I Y	UF	SUNUMA	,	
		de la		

Jacolyn Greetal NOTARY PUBLIC IN AND FOR SAID STATE MY COMMISSION EXPIRES: 10/20/

COUNTY SURVEYOR'S CERTIFICATE


ED Walke COUNTY SURVEYOR

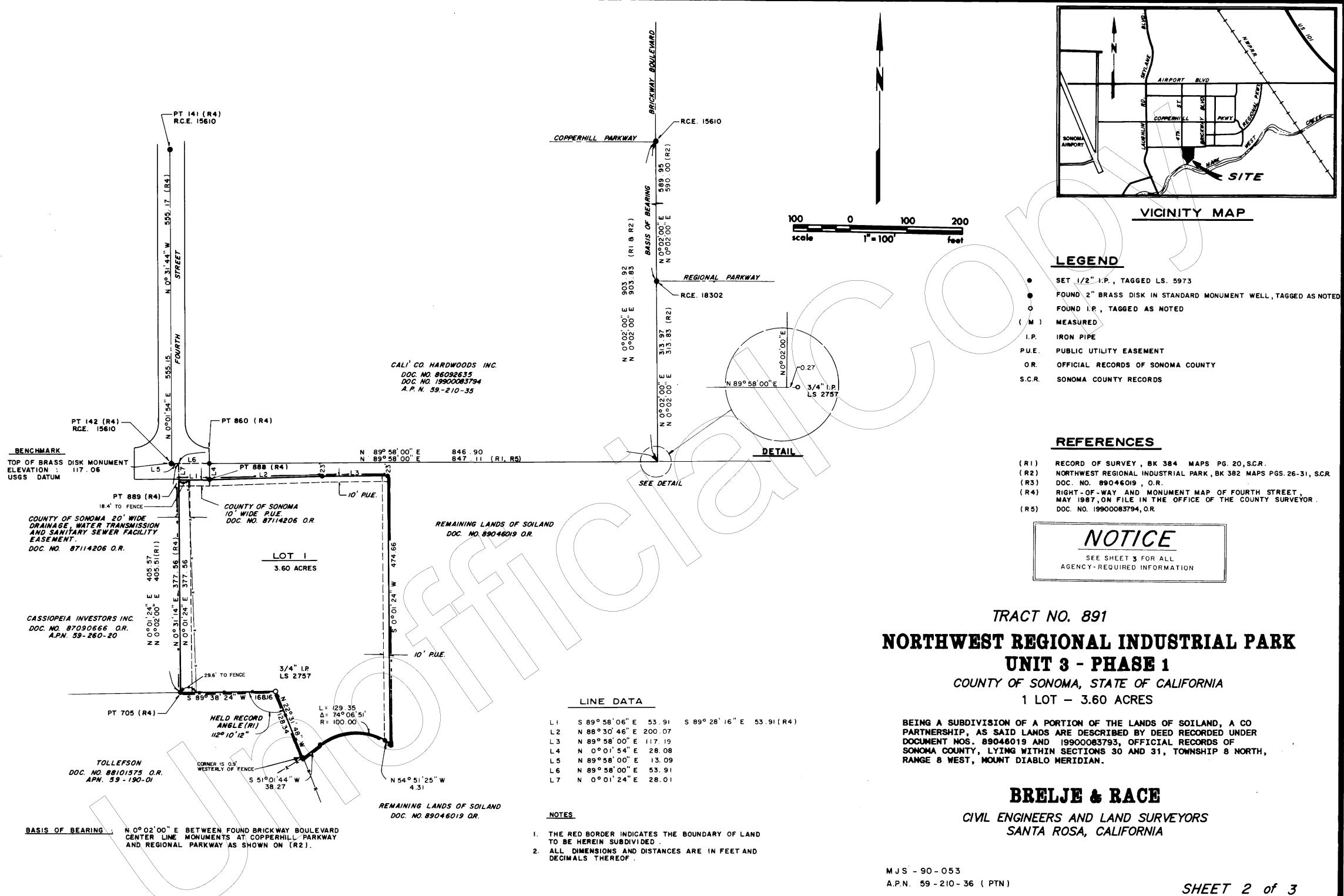
COUNTY OF SONOMA, STATE OF CALIFORNEL

SIGNATURES OMITTED

THAT DEED OF TRUST RECORDED	UNDER DOCUMENT NO.	, A CORPORATION, TRUSTEE UNDER 8946020, OFFICIAL RECORDS OF CONSENTS TO THE MAKING AND FILING			
		CAUSED ITS NAME TO BE AFFIXED			
FIDELITY NATIONAL TITLE INS					
Laipfall,	TTT TIT	LE:			
TRUSTEE'S NOTARY CERTIFICAT	Ę				
STATE OF CALIFORNIA)					
) SS COUNTY OF SONOMA)	5.				
DULY COMMISSIONED AND SWORN PE SATISFACTORY EVIDENCE. TO B	IC IN AND FOR SAID S A, PERSONALLY APPEAR ERSONALLY KNOWN TO BE THE CONT , VALUE INSURANCE COMPANY,	A CORPORATION, AND ACKNOWLEDGED TO	RECORDER'S CERTIFICATE FILED THIS 27 DAY OF 500 BOOK 465 OF MAPS, AT PAGES 9-17 COUNTY OF SONOMA.	, AT THE REQUEST OF THE COUNTY CLERK,	
IN WITNESS WHEREOF, MY	HAND AND OFFICIAL	SEAL.	FEE PAID: \$	90-096110	
NOTARY PUBLIC IN AND FOR SA MY COMMISSION EXPIRES:	AID STATE AND COUNTY		Bornic A. Peterson COUNTY RECORDER COUNTY OF SONOMA, STATE OF CALIFORNIA	DEPUTY Jem	
TENTATIVE MAP THEREOF TAKEN STATE OF CALIFORNIA, ON MAY PROVISIONS OF THE SUBDIVISI APPLICABLE AT THE TIME OF A AND I AN SATISFIED THAT SAT	WALKER , HER E REQUIREMENTS OF TH N BY THE PLANNING CO (17, 1990, BY RESOL (ON MAP ACT AS AMEND (ON MAP ACT AS AMEND (ON MAP IS TECHNICALL)	ED AND OF ANY LOCAL ORDINANCE ATIVE MAP HAVE BEEN COMPLIED WITH,	THE STATE OF CALIFORNIA, AND THAT THIS COMPLETE SURVEY MADE BY ME OR UNDER MY		
COUNTY SURVETOR	ALD ALD ALL AND ALL AN	ONA CARACTER OF CONTRACT	TRACT NO. 891		
	₩ Ext: 32.31				
* Exp 322,93 *			NORTHWEST REGIONAL INDUSTRIAL PARK UNIT 3 - PHASE 1 <i>COUNTY OF SONOMA, STATE OF CALIFORNIA</i> 1 LOT - 3.60 ACRES		
PROVISIONS OF SECTION 6643	6 OF THE SUBDIVISION	ERESTS HAVE BEEN OMITTED UNDER THE MAP ACT; THEIR INTEREST IS SUCH H SIGNATURES ARE NOT REQUIRED BY	BEING A SUBDIVISION OF A PORTION OF PARTNERSHIP, AS SAID LANDS ARE DESCR DOCUMENT NOS. 89046019 AND 199000837 SONOMA COUNTY, LYING WITHIN SECTIONS RANGE 8 WEST, MOUNT DIABLO MERIDIAN.	IBED BY DEED RECORDED UNDER 93, OFFICIAL RECORDS OF	
NAME	RECORDED	NATURE OF INTEREST			
COUNTY OF SONOMA	DOC. NO. 87114206	DRAINAGE, WATER TRANSMISSION, SANITARY SEWER FACILITIES AND PUBLIC UTILITY EASEMENT	BRELJE &	RACE	
			CIVIL ENGINEERS AND L. SANTA ROSA, CA		
			MJS-90-053 APN 059-210-36(PTN)		

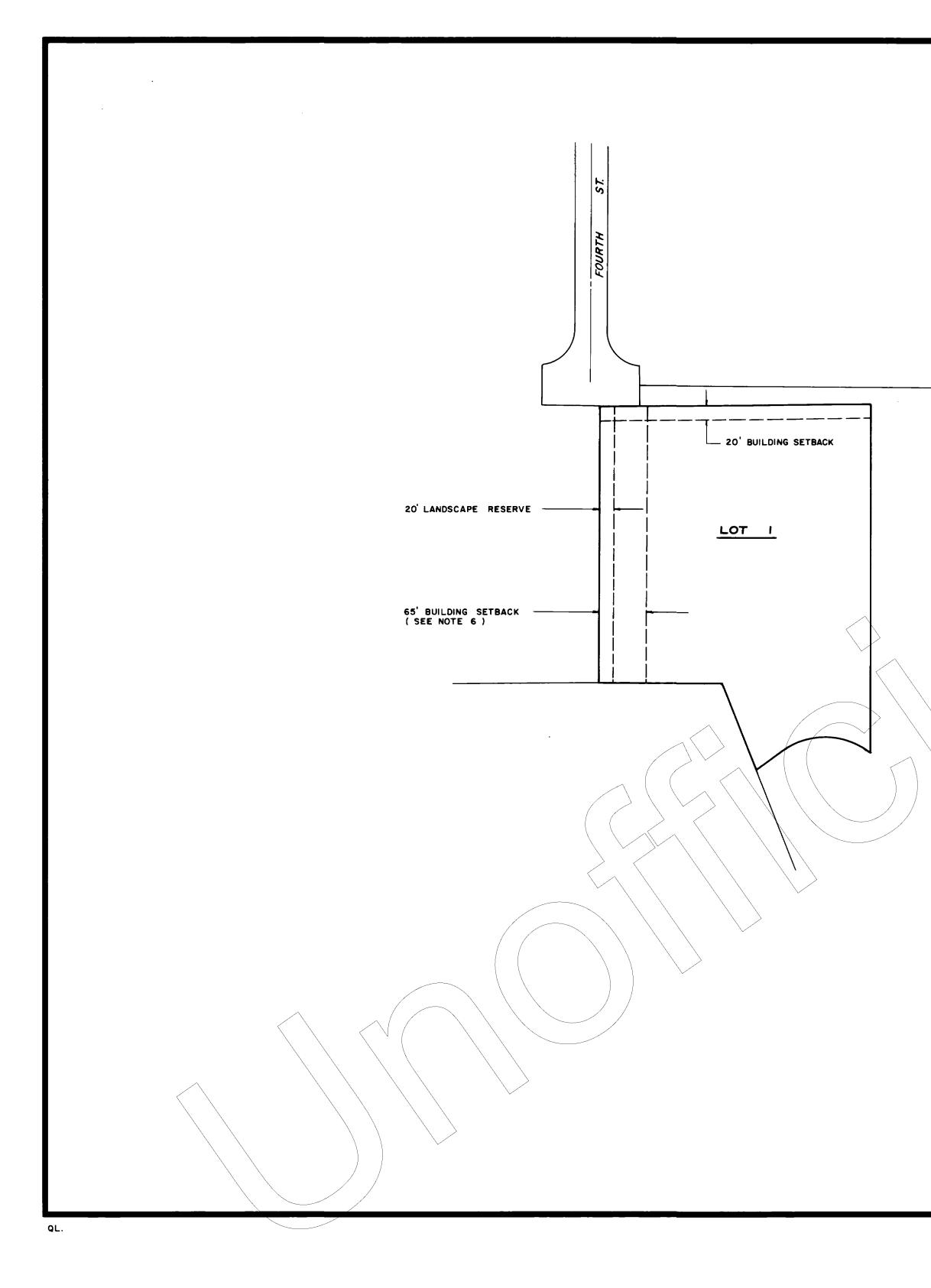
1419











NOTES

- 1. DEVELOPMENT ON ALL LOTS MUST COMPLY WITH MOISE REQUIREMENTS OF TABLE ME-2 OF THE SONOWA COUNTY GENERAL PLAN.
- 2. A MININUM TWENTY FOOT LANDSCAPED FRONT YARD SETBACK FROM PUBLIC RIGHT-OF-WAYS IS REQUIRED AT TIME OF DEVELOPMENT ON ALL LOTS.
- 3. ALL APPLICABLE COUNTY DEVELOPMENT FEES SHALL BE PAID PRIOR TO BUILDING PERMIT ISSUANCE.
- 4. IF ARCHAEOLOGICAL INDICATORS OF HUMAN REMAINS ARE UNCOVERED DURING DEVELOPMENT, WORK IS TO BE TEMPORARILY HALTED AND A QUALIFIED ARCHAEOLOGIST AND THE COUNTY PLANNING DEPARTMENT CONSULTED.
 - SIDEWALKS SHALL BE REQUIRED AT THE TIME OF DEVELOPMENT OF INDIVIDUAL PARCELS ON THE SOUTH AND WEST SIDE OF ALL NEW STREETS. SIDEWALKS SHALL NEET ALL PUBLIC WORKS STANDARDS AND BE MADE OF CONCRETE CONTINUOUSLY ACROSS DRIVEWAYS.
 - THE BUILDING SETBACK ON THE WESTERLY HALF OF LOT 4 NAY BE REDUCED BY THE COUNTY DESIGN REVIEW COMMITTEE IF THE LANDSCAPE RESERVE AREA IS INCREASED TO 30 FEET AND ADEQUATELY LANDSCAPED.

SITE DRAINAGE AND REVIEW FEES:

5.

6.

7/.

DRAINAGE AND GRADING PLANS FOR THE SUBJECT PARCELS HAVE NOT BEEN PREPARED. BEFORE APPROVAL OF BUILDING PERMITS FOR EACH INDIVIDUAL PARCEL, A DRAINAGE PLAN MUST BE SUBMITTED AND APPROVAL OBTAINED FROM THE SONOWA COUNTY WATER AGENCY. A DRAINAGE REVIEW FEE AS ESTABLISHED BY THE BOARD OF DIRECTORS WILL BE DUE AT THAT TIME FOR EACH PARCEL.

TRACT NO. 891

NORTHWEST REGIONAL INDUSTRIAL PARK UNIT 3 - PHASE 1

COUNTY OF SONOMA, STATE OF CALIFORNIA

1 LOT - 3.60 ACRES

BEING A SUBDIVISION OF A PORTION OF THE LANDS OF SOILAND, A CO PARTNERSHIP, AS SAID LANDS ARE DESCRIBED BY DEED RECORDED UNDER DOCUMENT NOS. 89046019 AND 19900083793, OFFICIAL RECORDS OF SONOMA COUNTY, LYING WITHIN SECTIONS 30 AND 31, TOWNSHIP 8 NORTH, RANGE 8 WEST, MOUNT DIABLO MERIDIAN.

BRELJE & RACE

CIVIL ENGINEERS AND LAND SURVEYORS SANTA ROSA, CALIFORNIA

MJS-90-053 APN 059-210-36(PTN)

SHEET 3 of 3

1419

